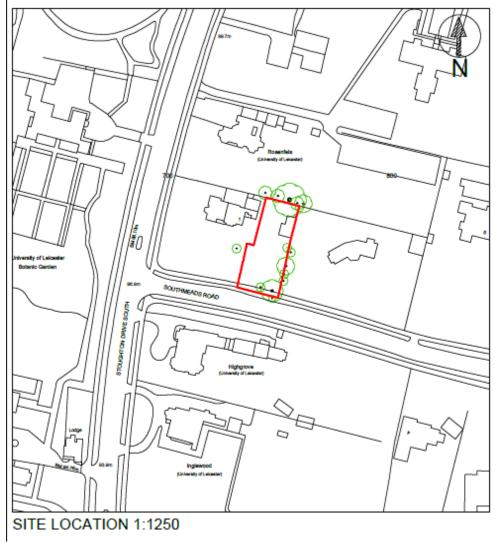
Development Control Committee 28 September 2023 Oadby & | Our borough -Wigston the place to be

22/00187/FUL

Land to the East of Ash Lodge, Stoughton Drive South, Oadby

Oadby & | Our borough -Wigston | the place to be

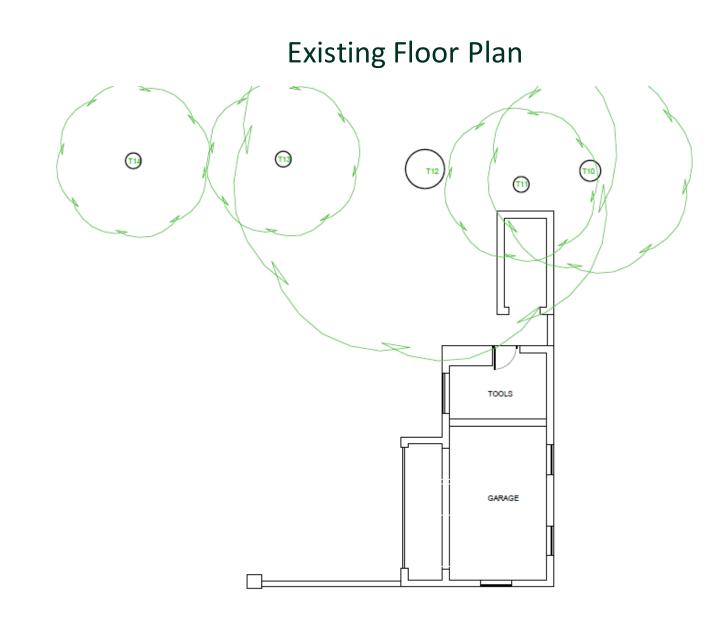




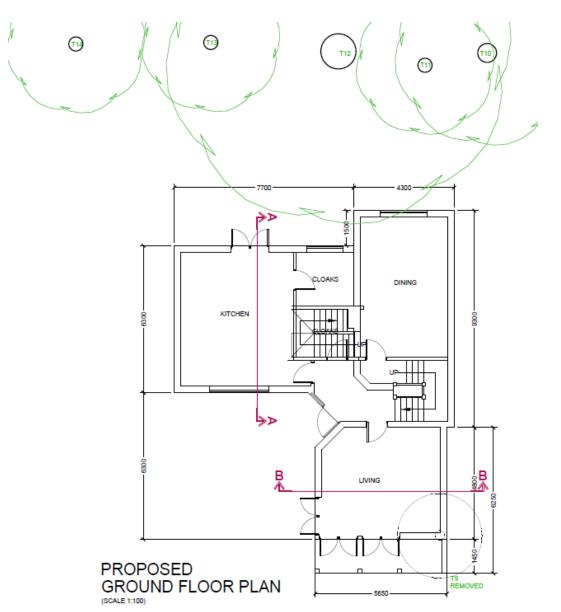
Proposed Site Plan



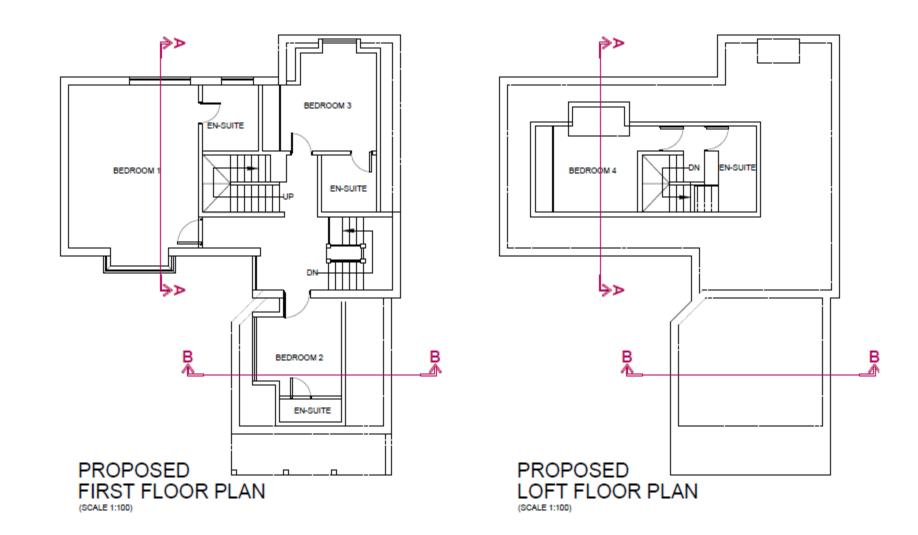
PROPOSED SITE 1:500



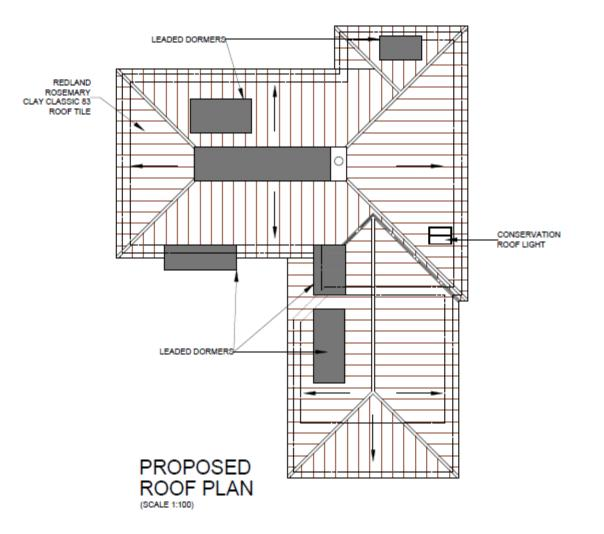




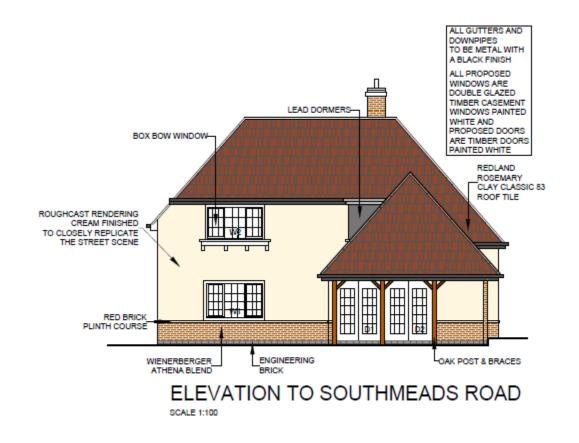
Proposed First Floor & Loft Plan



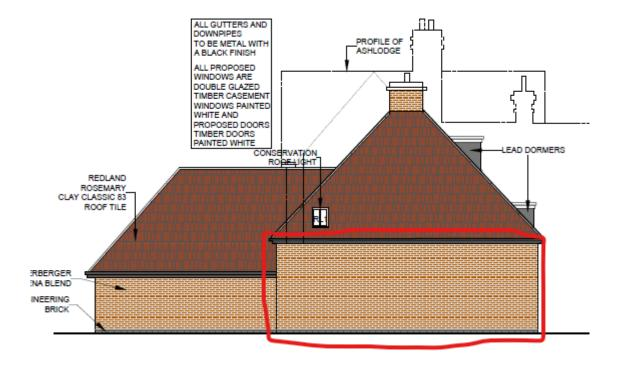
Proposed Roof Plan



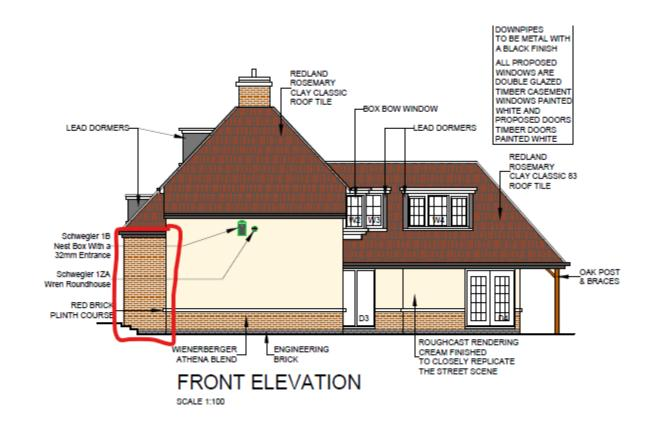
Proposed Front Elevation



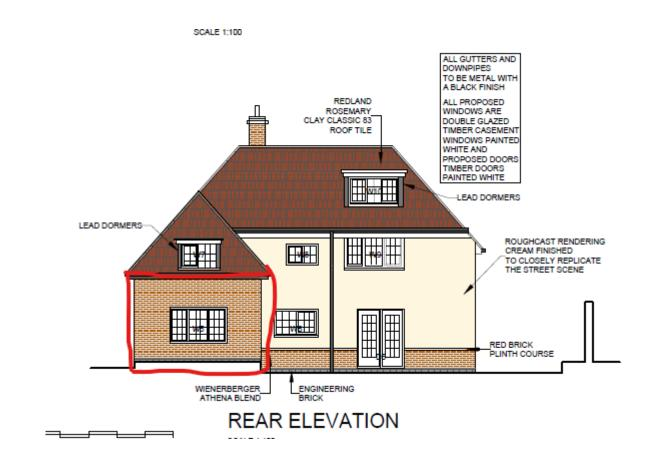
Elevation to Whitewings (side)



Elevation to Ash Lodge (side)



Rear Elevation



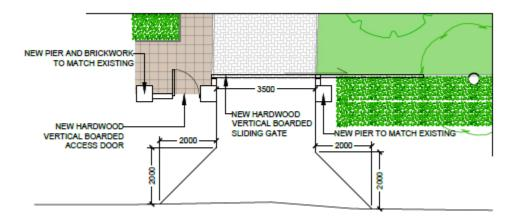
Street Scene



STREET SCENE

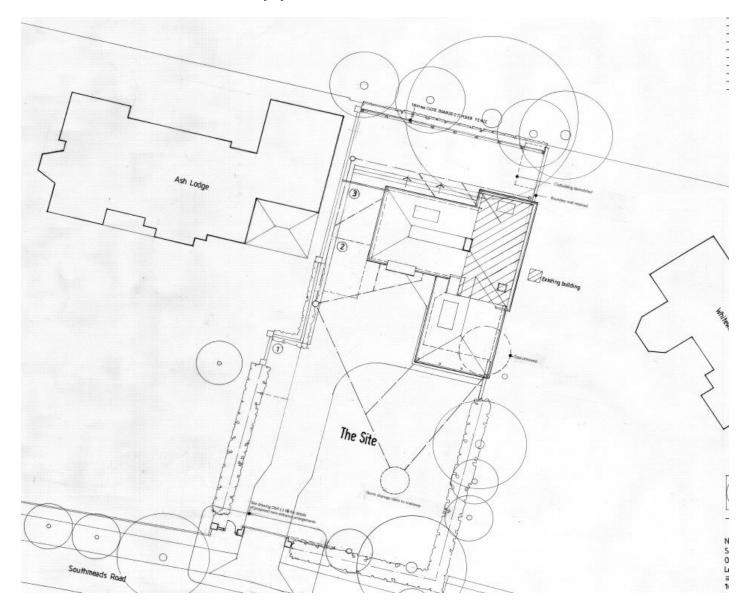


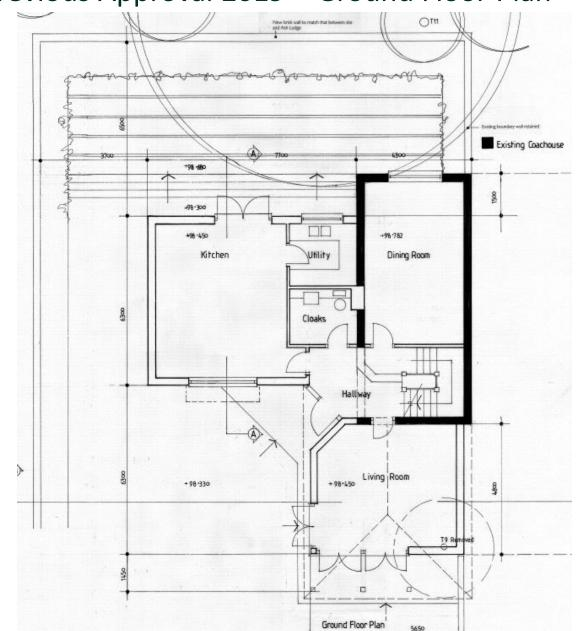
Proposed Entrance Details





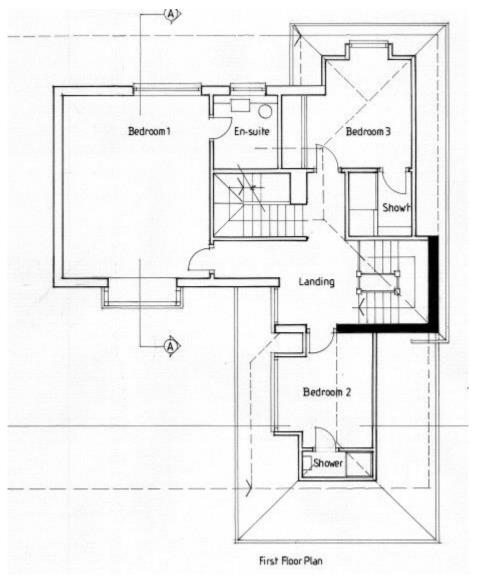
Previous Approval 2019 – Site Plan



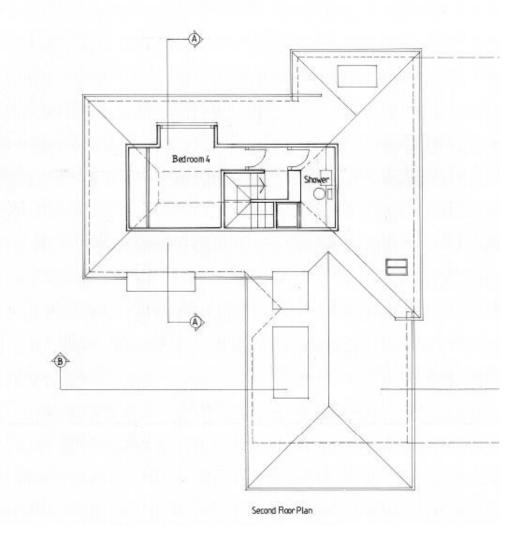


Previous Approval 2019 – Ground Floor Plan

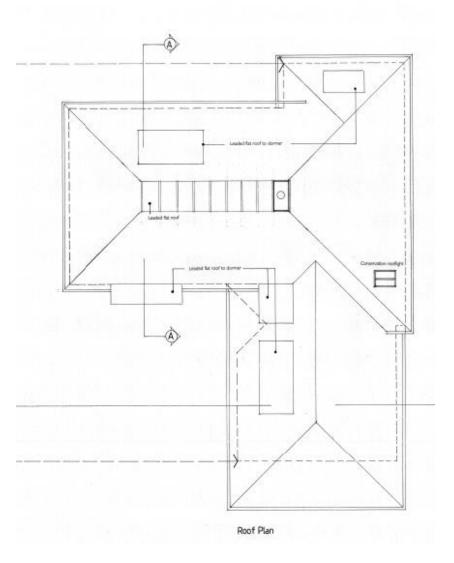
Previous Approval 2019 – First Floor Plan



Previous Approval 2019 – Loft Plan



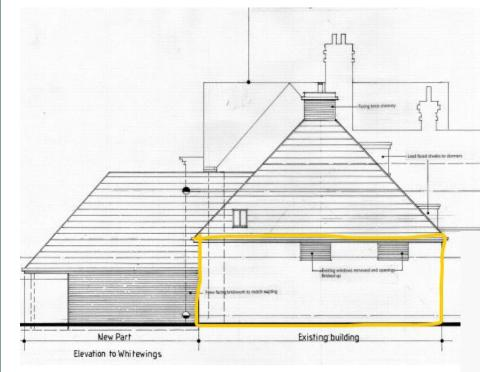
Previous Approval 2019 – Roof Plan



Previous Approval 2019 – Elevations

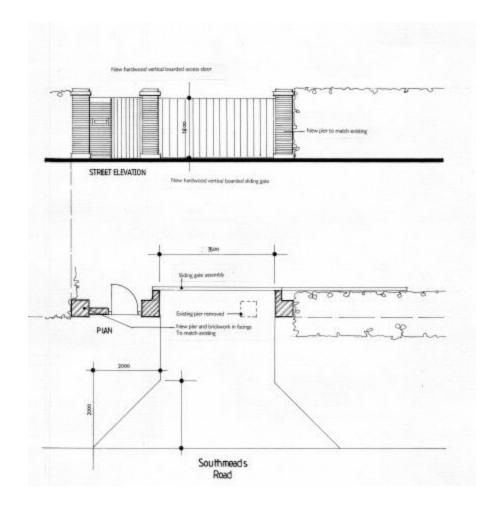


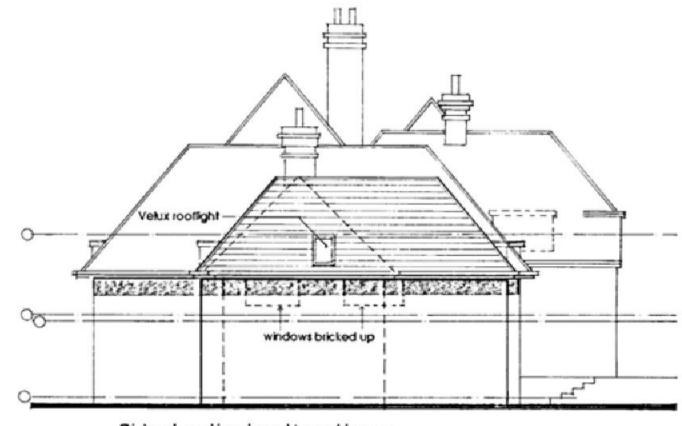
Previous Approval 2019 – Elevations



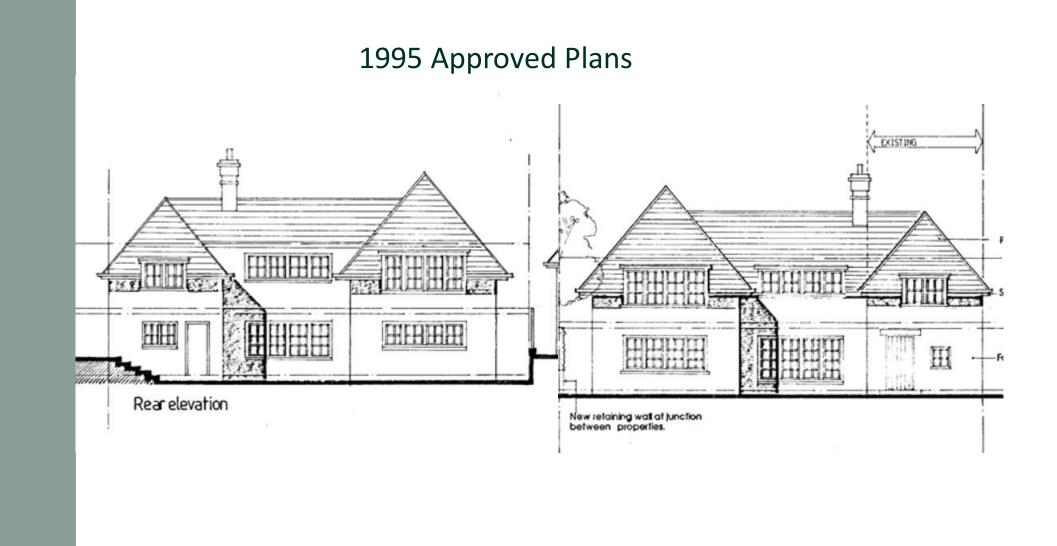


Previous Approval 2019 – Boundary treatment



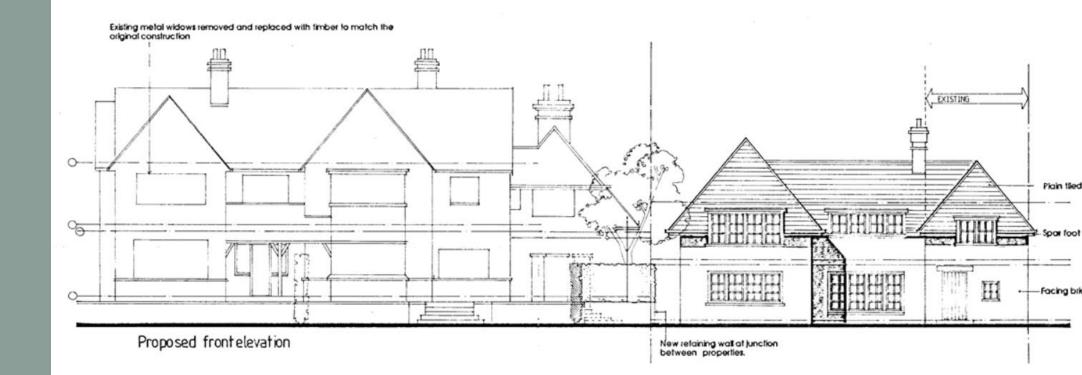


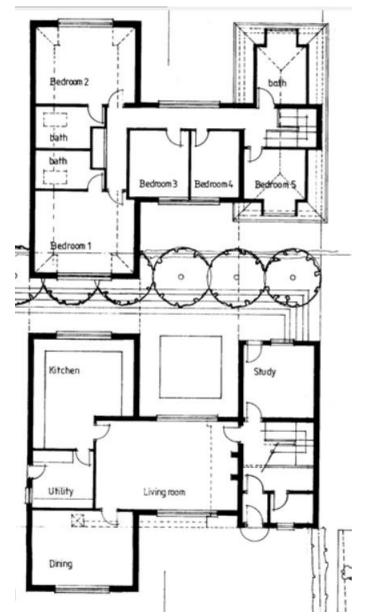
Side elevation to adjacent house

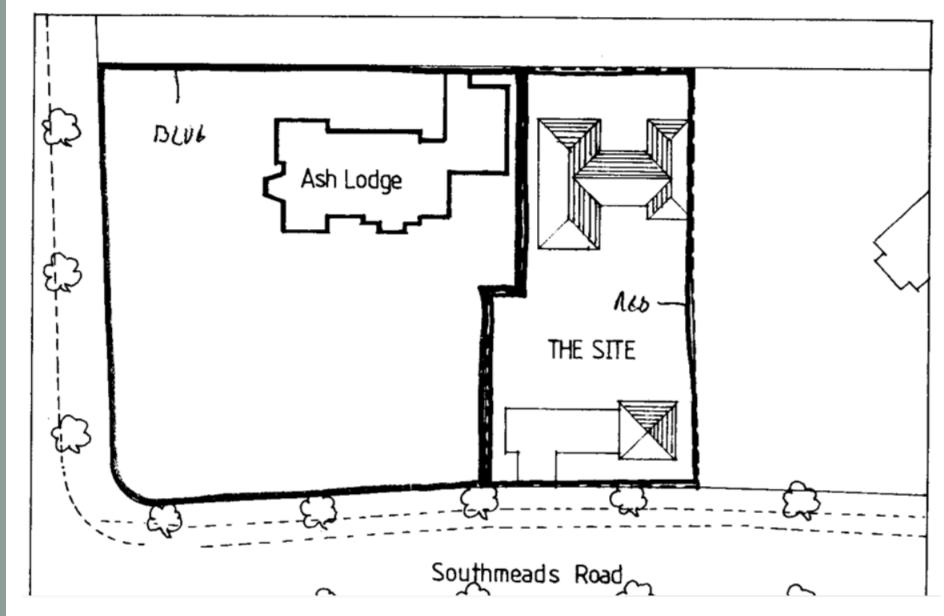


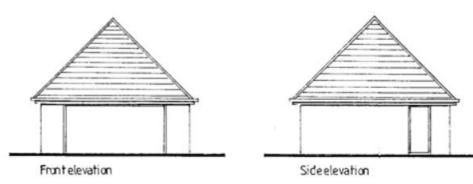


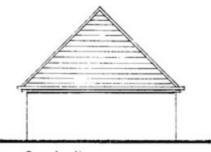
Side elevation



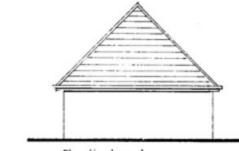








Rearelevation



Elevation to road

GARAGE

Photographs






























23/00044/OUT

86 Station Road, Wigston Leicestershire LE18 2DJ

Oadby & | Our borough -Wigston | the place to be

Aerial View of Site



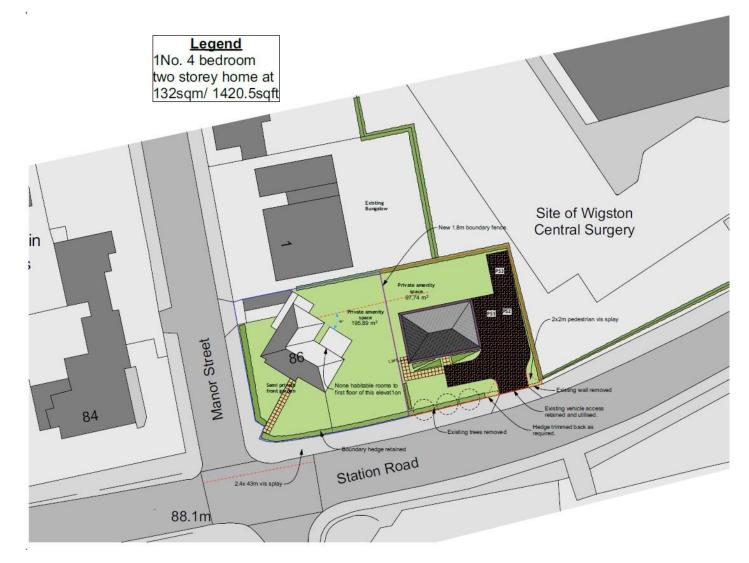
Site Context



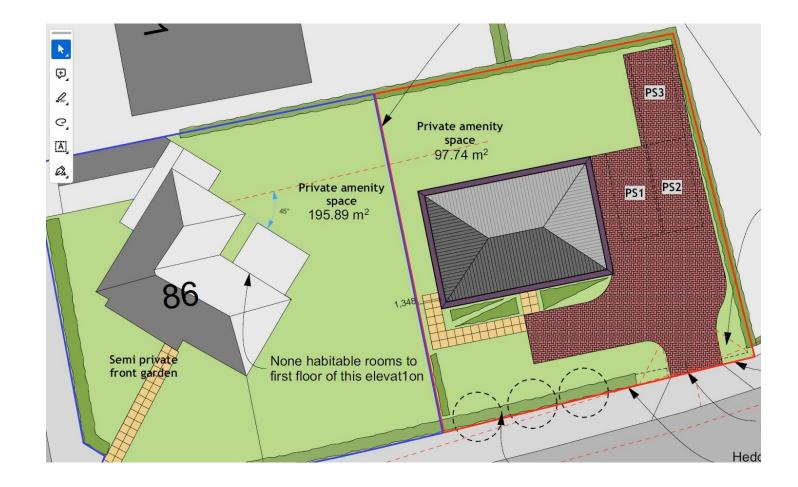
Location Plan



Indicative Layout



Indicative Layout Close Up



Access from Station Road



Historic Picture of Access



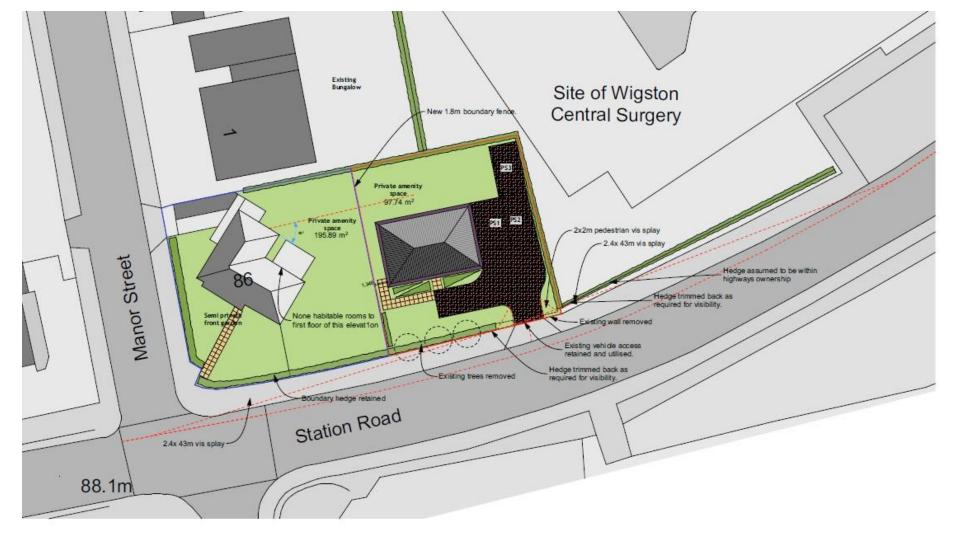
Street Scene to East



Street Scene to West



Visibility Splays



Hedge Set Back



Aerial View of Site

